学際大規模情報基盤共同利用•共同研究拠点公募型共同研究 平成28年度採択課題

8th Symposium

jh160056-ISH

Joint Usage / Research Center for Interdisciplinary Large-scale Information Infrastructures

渡場康弘 (奈良先端科学技術大学院大学)

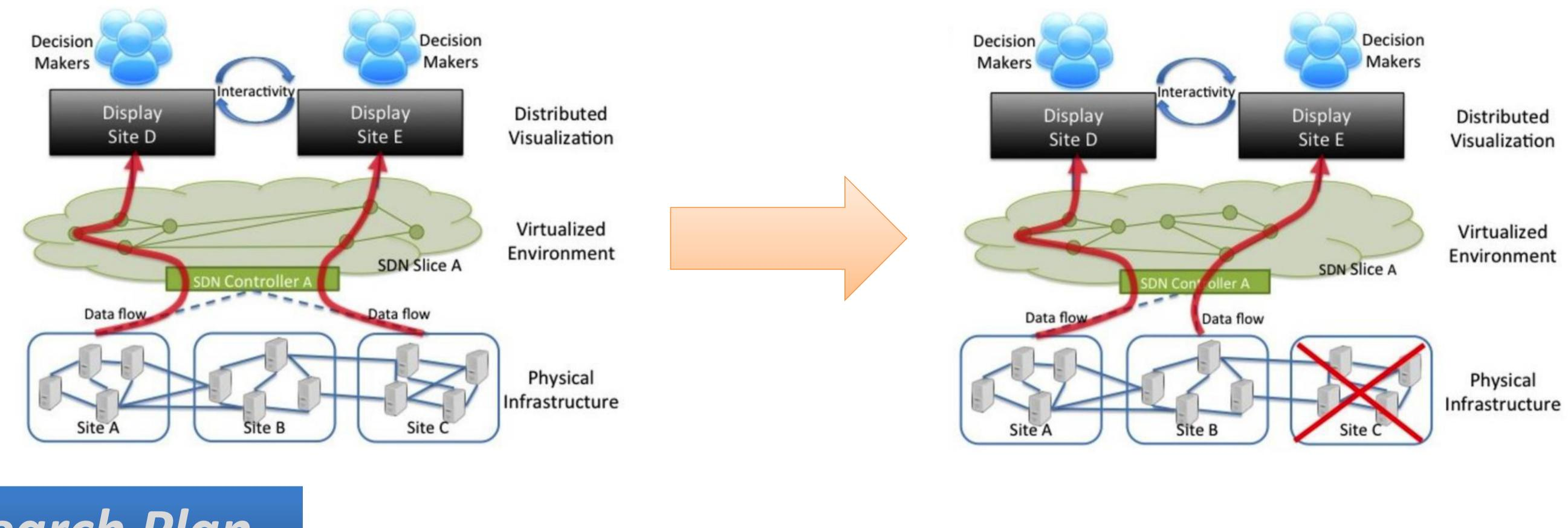
Toward a resilient software defined infrastructure to support disaster management applications

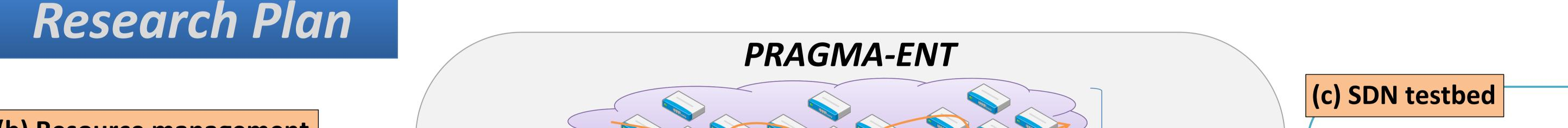
Motivation and Objectives

- The concept of Information-as-a-Service (InfaaS) is a critical one for disaster management, before, during, and after a disaster.
- Critical need for a system that synchronizes, visualizes, and maintains different types of data, between different groups of decision makers.
- Information continuity should be maintained even as different portions of the infrastructure are compromised, thus requiring fault tolerant components.
- The use of software-defined techniques has the potential to offer the needed flexibility and resilience to IT infrastructures. ullet
- The goal is to prototype a software-defined IT infrastructure to support the continuous distributed visualization for big data analysis during a ullet

disaster.

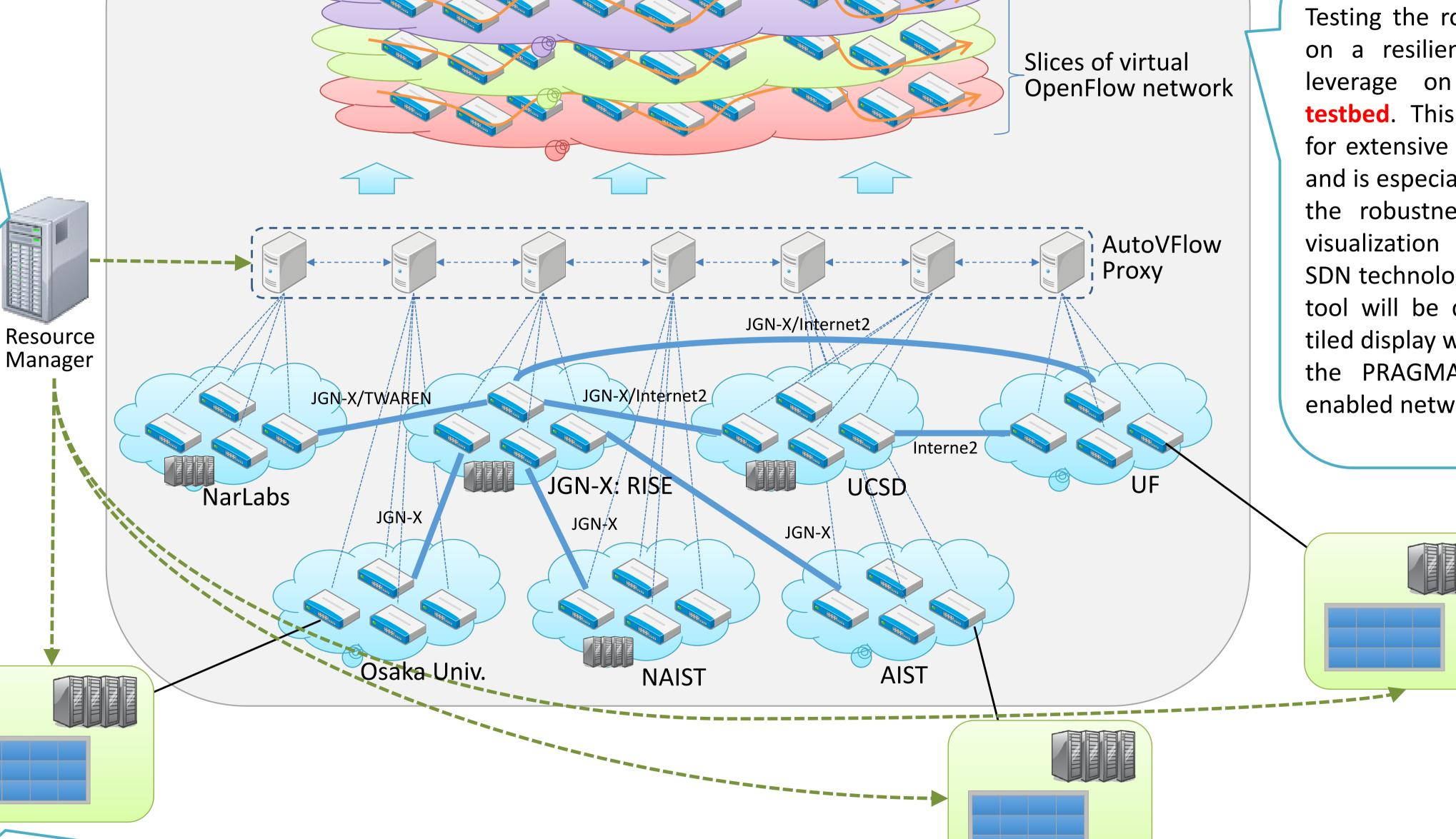
This is a first step in developing a large-scale crisis informatics system that is flexible and reconfigurable depending on the needs during a disaster. \bullet





(b) Resource management

Since the synchronization of data presentation requires quick generation of map data for different resolutions and frame adjustment for the rate corresponding network streams, it is essential to allocate an appropriate set of resources to The these demands. meet creation of such SDN based infrastructure is developed on the SDN-enhanced JMS framework, which allows control of both computational and network the based on resources requirements.



Testing the robustness of the tool on a resilient infrastructure will leverage on the **PRAGMA-ENT** testbed. This testbed is designed for extensive network experiments and is especially suitable for testing the robustness of the multi-site visualization tool and underlying SDN technologies. The visualization tool will be deployed at different tiled display walls and connected to the PRAGMA-ENT through SDNenabled network.

(a) Multi-site visualization tool



It is implemented as a virtual "whiteboard" or workspace where the same data is presented to multiple visualization environments in geographically distinct regions. Geographical maps are an essential starting point of discussion among decision makers, thus as a first step, this research project will deploy a collaborative environment centered on geographical maps among multiple large-scale visualization devices. This multi-site visualization tool can superimpose a large variety of geo- and time- referenced data from different sources on the geographical map, providing all decision makers with a shared set of geo- and time-referenced data.

Collaborating Researchers:

Yasuhiro Watashiba⁽¹⁾(Representative), José Fortes⁽²⁾(Vice-Representative), Jason Haga⁽³⁾(Vice-Representative), Kohei Ichikawa⁽¹⁾(Vice-Representative), Susumu Date⁽⁴⁾, Hirotake Abe⁽⁵⁾, Yoshiyuki Kido⁽⁴⁾, Hiroaki Yamanaka⁽⁶⁾, Ryousei Takano⁽³⁾, Ryusuke Egawa⁽⁷⁾ (1) Nara Institute of Science and Technology, (2) University of Florida, (3) National Institute of Advanced Industrial Science and Technology, (4) Osaka University, (5) University of Tsukuba, (6) National Institute of Information and Communications Technology, (7) Tohoku University

学際大規模情報基盤共同利用・共同研究拠点 第8回シンポジウム Japan High Performance Computing and Networking plus Large-scale Data Analyzing and Information Systems 2016年7月14日,15日

JHPCN

THE GRAND HALL (品川)